

School Streets – Overview

Children and Education Scrutiny Sub-Committee

21st October



Aims of the Scheme



 Encourage activity, reduce pollution, and help growth, learning and development.

Promote sustainable travel methods

Improve road safety at the school gate



Traffic Inducing Traffic



The First 50 Schools



50 streets programmed for completion by May 2022

(See appendix A for detailed overview)

- 21 complete
- 9 begin construction this year
- Remainder on site next year



What is a School Street



• Identified via local knowledge and stakeholder engagement.

Features include:

- An AM/PM motor vehicle restriction aligned to school times
- Measures to encourage sustainable travel
- "Greening" elements

Our schemes go further than other boroughs which often do not include public realm improvements





The Approach



- Preliminary engagement with the Head Teacher to explain concept, understand concerns, process for developing scheme, intended outcomes and engagement.
- Local data collection Site observations to understand traffic conditions and local issues, Traffic volume and speed surveys, collision data and opportunities for active travel
- Recommendation Report: Recommendation report for each school outlining issues and traffic calming proposals and sustainable transport measures.
- Consultation: With schools and key stakeholders to gain discussion/observations in general including likely limitations, constraints, and design considerations.
- Consideration for Approval Mayor's Traffic Meeting



Consultation



- Consultation leaflet sent to properties around school
- Leaflet sent to schools who distribute to parents
- Engagement via council's Consultation Hub and facilitated face to face events where appropriate
- Questionnaire can be posted or completed online
- Results collected, analysed, and presented to Mayor at Traffic Meeting for approval





Resident Participation



Most resident see benefits of school streets and project aims. However;

- Any scheme that impacts vehicles can be controversial
- Concerns regarding access to properties during restriction times
- Concerns regarding displacement of traffic and loss of parking





School Participation



- Key role in gathering views and shaping design
- Some schools are more engaged with sustainable travel schemes, e.g. STARS
- Engagement with some schools on active travel remains a barrier
- Covid19 has meant schools struggled with capacity to assist with project with limited engagement methods available



Example Schemes – John Scurr
















St Luke's & CW College









Interdependencies and Challenges




- Numbers of residents impacted by school street
- Style of school street public realm improvements required
- Loss of parking / impact on vehicles
- Cost / Time implications to deliver measures (e.g. camera installation)
- How engaged in the process the school is?



Covid19 Specific Challenges



- Delays to project implementation and engagement with schools due to closure
- Traffic not representative of normal levels
- Changes to how schools' operate entrances
- Potential reduction in priority within schools due to limited capacity





How Schools Can Support.



- Hold events and meetings on site
- Using school engagement specialists to raise awareness of scheme
- Develop methods to boost access to those that do not engage
- The Head's Consultative?





Appendices:

- A) Programme Overview
- B) Example of Engagement Material

Appendix A – Programme Overview



							IOWER HAMLEIS
English Martyrs	Completed schemes	Old Palace	Completed schemes - futher consultation	Clara Grant	Consultation compelte, in constuction phase	St Saviours	Consultation compelte, in constuction phase
Bluegate Fields	Completed schemes	Cubitt Town	Completed schemes	Arnhem Wharf	Completed schemes	Wellington	Consultation compelte, in constuction phase
Ben Johnson	Completed schemes	Bonner	Completed schemes	Lawdale	Completed schemes	Our Lady & St Joseph	Consultation complete, issues raised that require further works
Harry Roberts	Completed schemes	St Lukes	Completed schemes - motor vehicle restriction consultation	Bigland (LS)	Consultation complete - within Shadwell LS	Canon Barnet	Engagement / Design Phase
Globe	Completed schemes - futher consultation on expanded scheme requested	Canary Wharf College (added)	Completed schemes - motor vehicle restriction consultation	Mowlem (LS)	Consulted complete - within Old Ford LS	Smithy Street (+possibly Redmans)	Engagement / Design Phase
Malmesbury	Completed schemes	Chisenhale (added)		St Elizabeths Catholic School (LS)	Consulted complete - within Old Ford LS	William Davis	Engagement / Design Phase
Culloden	Completed schemes	Old Ford (LS)	Consultation compelte, in constuction phase	Phoenix Upper School	Consulted upon schemes, construction	Solebay	Engagement / Design Phase
Elizabeth Selby (LS)	Completed schemes	Harry Gosling	Consultation complete, issues raised that require further works	Woolmore	Consultation complete, issues raised that require further works	Hermitage	Engagement / Design Phase
St Peters (LS)	Schemes currently under construction - zebra crossing etc.	Kobi Nazrul	Consultation compelte, in constuction phase	Manorfield	Consultation complete, issues raised that require further works	Bangabandu	Engagement / Design Phase
Seven Mills (LS)	Completed schemes	Mayflower	Consultation compelte, in constuction phase	Stebon	Consultation compelte, in constuction phase	St Pauls with St Lukes	Engagement / Design Phase
Virginia (LS)	Completed schemes	Bygrove	Consultation compelte, in constuction phase	Marion Richardson	Consultation compelte, in constuction phase	St Pauls / Shapla Primary	Engagement / Design Phase
Marner	Completed schemes - bus stop issue still outstanding	Lansbury Lawrence	Consultation compelte, in constuction phase	Hague	Consultation compelte, in constuction phase	Cvril Jackson P	Engagement / Design Phase
Columbia (LS)	Schemes currently under construction	Thomas Buxton (LS)	Engagement / Design Phase	Stuart Headlam	Consultation compelte, in constuction phase	,	
Cayley	Completed schemes	St Anne's RC (LS)	Engagement / Design Phase	St Edmunds	Consultation compelte, in constuction phase		
Olga (LS)	Consultation compelte, in constuction phase	John Scurr	Completed schemes	Harbinger	Consultation compelte, in constuction phase		

Appendix B - Example of Engagement Material



School Streets



hool streets are ploneering schemes to transform roads riside schools, so that pedestrians and cyclists can use them safely at school start and finish times. The Mayor of Fower Hamlets has an aspiration to develop 50 School Streets walk or wheel to and from school. School streets aim to encourage activity, reduce pollution and help growth, learning

Each school will have different proposals, but all will feature preenery to improve air quality and the environment for

everyone. Staff, residents and businesses will still be able to access the area while making it safer and guieter for the

Why do we need School Streets?

Improve road safety Unfortunately, children are some of the most vulnerable road users. We will look at the design of the roads and payements to make it as safe as possible for children on the way to school. Find out what's happening at your school at www.towerhamiets.nov.uk/schoolstreets

Protect children from pollution Harmful air pollution affects the health and wellbeing of children and most schools in Tower Hamlets are exposed to motor vehicle traffic furnes. Children's lung capacity can be reduced by breathing toxic air which can affect all organs in their body and their long-term health. Green walls, trees and gardens can absorb noise and pollution with some roads outside schools closed to traffic at drop-off and pick-up times. Find out more about our Breathe Clean campaign.

Encourage active travel Busy roads can make it feel unsafe to walk and cycle. We can widen pevements, introduce crossings and calm traffic to allow more children to safely walk accost and cycle. Where possible, schools can provide space for storing bikes and scooters safely. Find out more on the Tower Hamlets website.

We'd love to hear your views on the third phase of School Streets proposals:

- Clara Grant Primary School
- . Harbinger Primary School
- · Manorfield Primary School
- Our Lady and St. Joseph Catholic Primary School
- . St. Edmund's Roman Catholic Primary School Stebon and St. Paul's Way Primary School
- Stewart Headlam Primary School
- · Wellington Primary School

- Marion Richards Primary School

The above engagement closes at midnight on Wednesday 28 July 2021

If you require another format of any plan or explanation of the design proposals, e-mail schoolstreets@towerhamlets.gov.uk

The first phase of School Streets to be implemented in autumn 2020 included:

- . Ben Jonson Primary and Harry Roberts Nursery, Stepney Green road closures to motor vehicles (except residents) at drop-off and pick-up times
- . Elizabeth Selby Infants and Lewidale Junior, Bethnel Green Old Bethnel Green Road filters to reduce throughtreffic, changes in Pollard Street outside school gates to follow
- . English Martyrs Primary, Whitechapel Improved pavements, one-way system and road closures to motor shinias (evnent residents) at drop-off and nick-up times
- . Globe Town Primary, Bethnal Green road closures to motor vehicles (except residents) at drop-off and pick-up
- . Malmesbury Primery, Bow road closures to motor vehicles (except residents) at drop-off and pick-up times

Your feedback will help us reach a decision on whether to proceed with these proposals. The results will be published

here and on the Tower Hamlets School Streets page.

Should the Council proceed with these proposals, residents, businesses and schools will receive a letter to inform them about the start date of the scheme and registering a vehicle for exemption. Public notices advising of the changes will

Due to high levels of consultation responses, we will not be able to individually respond to all replies.

The Council will use the information you provide for the purpose of this proposal. We will not share the information with other Council departments or external bodies. We will always process your information in accordance with the law.

For more information on the basis on which we process, use and store your information, please refer to our Privacy

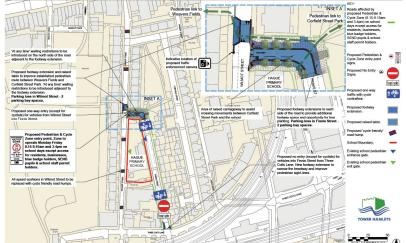
Page last updated: 04 August 2021, 13:30



(681 KB) (pdf)

low will the School Street work? MAYOR OF TOWER HAMLETS **SCHOOL STREETS HAGUE PRIMARY SCHOOL**

Hague Primary School - School Streets Proposals



Hague P	rimary	Schoo
Tell us wh	at you t	think



Alternatively, you can fold the document, seal it and post it to us using the free post address First line of address (door number and road name): Email address: 1. Are you a...? (Please tick the one that applies) Parent / quardian of child who attends the school Local resident Person who works in the area Business owner Other (please state) 2. If you are a parent, pupil or staff, how do you predominately travel to school? Walk Car Public transport 3. Do you agree or disagree with the School Street proposal to make Finnis Street (between Wilmot Street and Three Colts Lane) a pedestrian and cycle only zone between 8.15am-9.15am and 3.00pm-4.00pm on school days? Agree Don't know 4. Do you agree or disagree with the proposal to make Finnis Street one-way (except cycles) southbound from Wilmot Street? Agree 5. Do you agree or disagree with the introduction of a rain garden and general greening proposals around the school? Agree Don't know 7. If this proposal is implemented, would it encourage you to walk or cycle to school more? Don't know **Your Comments**

Please fill in your details and any comments and return this form to the school reception

The best of London in one borough

