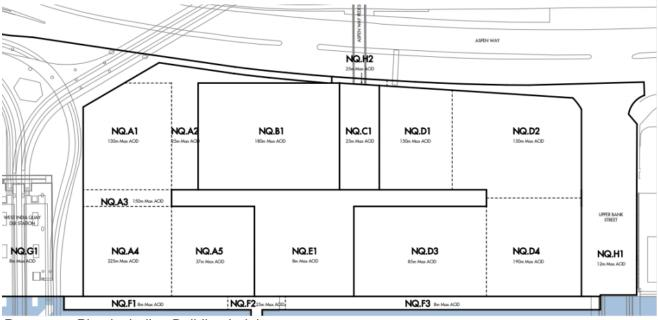
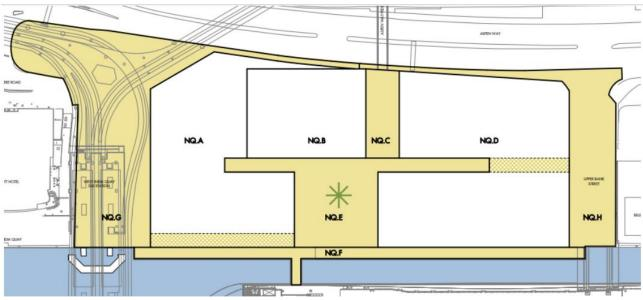
APPENDIX 2

SELECTION OF APPLICATION PLANS AND IMAGES




Parameter Plan including Building heights



Parameter Plan showing location of plots and open space



View from All Saints Churchyard. Yellow – maximum parameter. Blue – indicative.



View from Cannon Workshops (west of site)



Indicative site layout



Indicative site layout with east/west 'North Quay Way' blocked at western end



Indicative view of proposed 'North Quay Square' from dock



Indicative image of proposed connection to Poplar Footbridge



Indicative image from Poplar Footbridge towards Crossrail Station



Indicative image of east/west 'North Quay Way'



Indicative image of massing in wider Canary Warf context



Indicative site layout