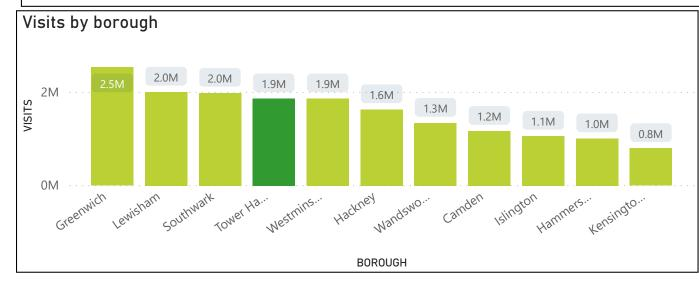
# Idea Store Data and Insight

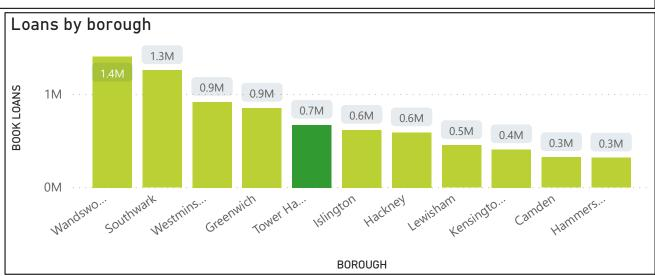
October 2020



#### **Local Authority comparison data**

BOROUGH	VISITS		ALL SITES AS PART OF STATUTORY SERVICE	OPEN 60+ HOURS	OPEN 45-59 HOURS	OPEN 30-44 HOURS	OPEN 10-29 HOURS
Camden	1171589	325780	9	1	4	3	1
Greenwich	2541630	855773	12	-	5	6	1
Hackney	1636184	591638	8	3	4	1	-
Hammersmith & Fulham	1012346	320658	4	3	1	-	-
Islington	1065699	619049	10	-	3	5	2
Kensington & Chelsea	801280	409952	6	-	4	-	2
Lambeth			9	n/a	n/a	n/a	n/a
Lewisham	2012709	454005	13	5	2	4	2
Southwark	1989494	1259821	11	5	1	2	3
Tower Hamlets	1872583	673540	8	5	2	1	-
Wandsworth	1344066	1406791	11	-	5	6	-
Westminster	1871364	918783	11	3	7	1	-

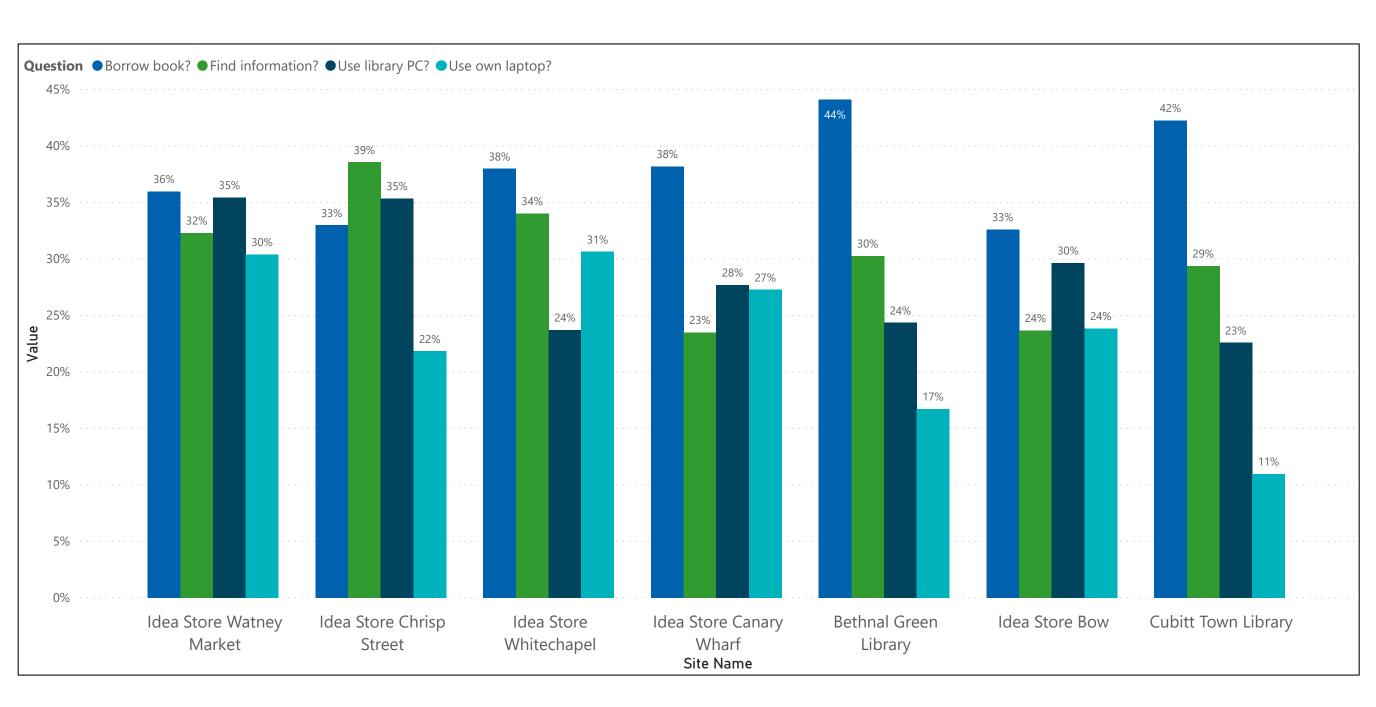




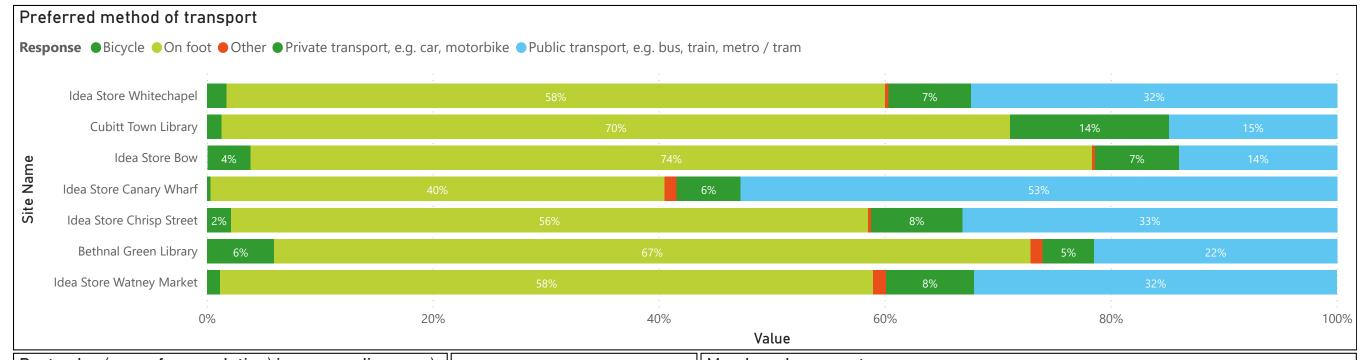
# Visits by year, month and day comparison

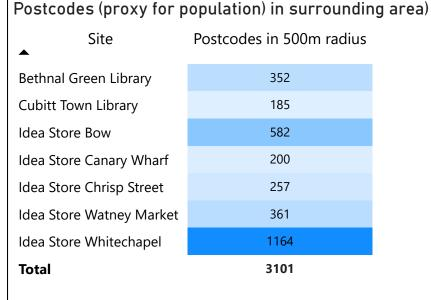


### **Reason for visit**



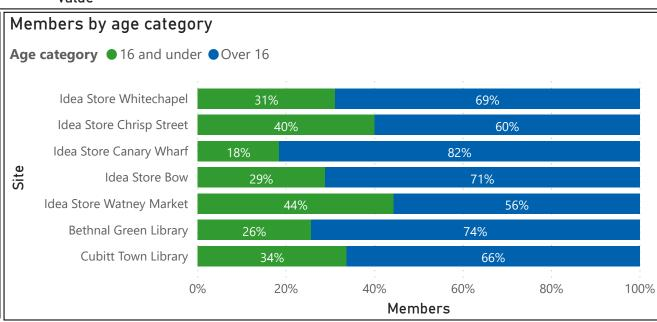
## **Travel and demographics**



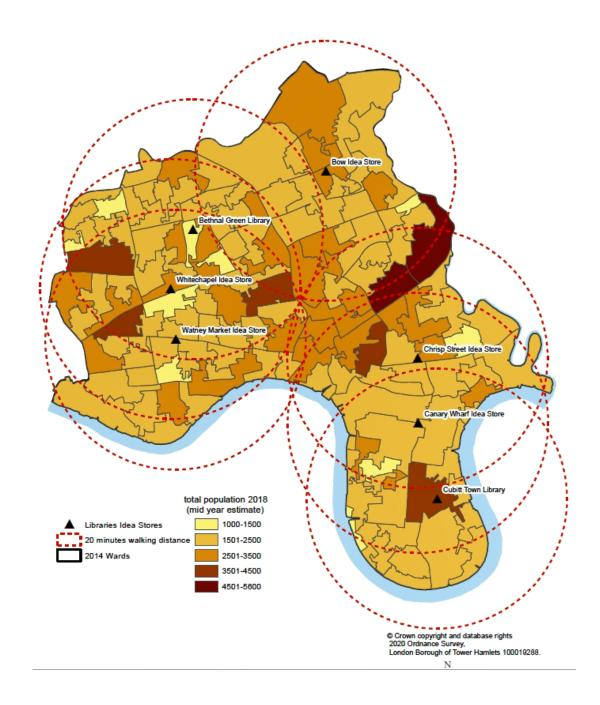


Please note: postcodes in the surrounding area is a rough proxy for population only. Housing tenure has a significant impact on the number of people who live at each postcode.

We do not currently have population data at a local level and subsequently we can only use postcodes as an indication of population.



## Current Idea Store and Library sites

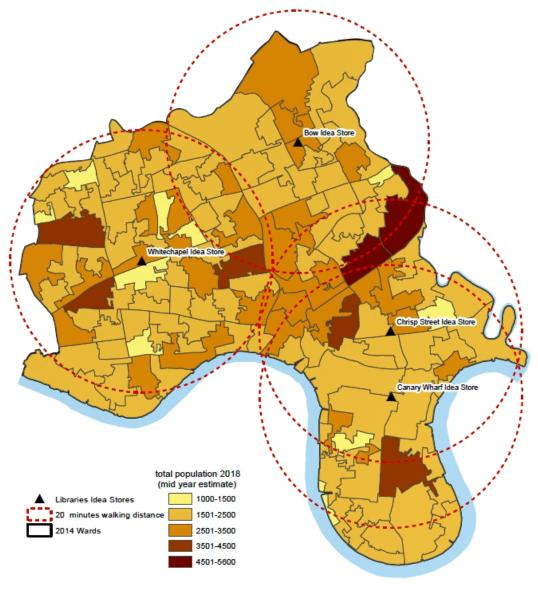


#### About this map

This map shows 20 minute walking buffer zones around each site in Tower Hamlets. It is designed to give a rough indication of site coverage across the borough. It is calculated based on an average walking pace and as the crow flies rather than by road / footpath network (something we are keen to develop later on).

An additional layer showing population at LSOA level has been overlayed to provide an indication of population within each of these buffer zones. The population data is dated 2018.

#### Situation if library sites and Watney Market close



© Crown copyright and database rights 2020 Ordnance Survey, London Borough of Tower Hamlets 100019288.

#### Possible future vision of Idea Store sites

