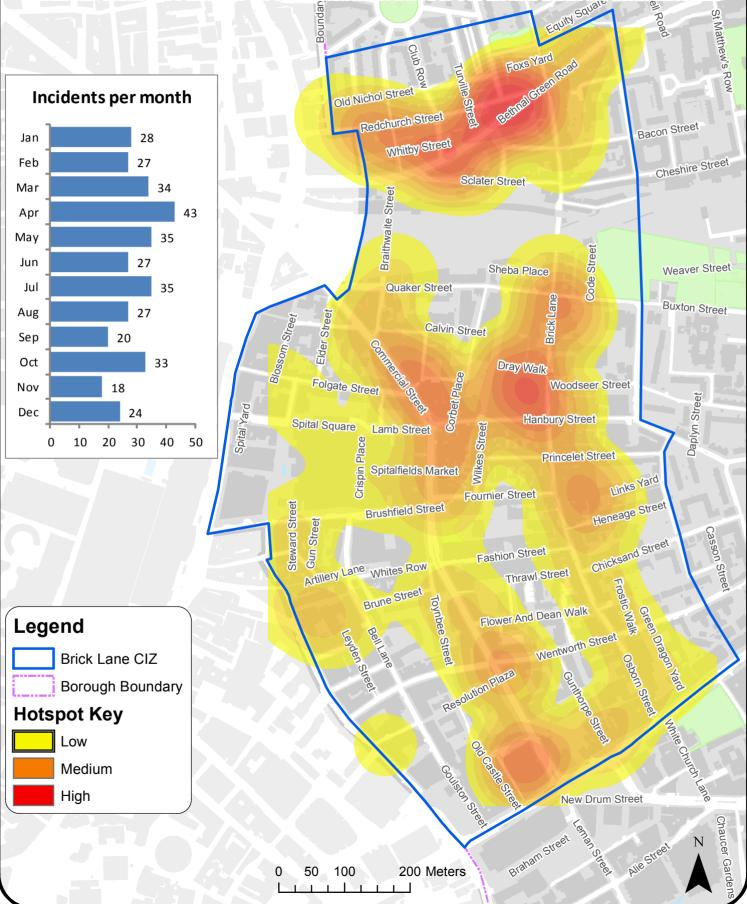
#### Appendix 1: Hotspot Maps A





# Brick Lane CIZ Hotspot Map 2017

Between 1 January 2017 and 31 Decemeber 2017 there were 351 incidents of crime or anti-social behaviour which were linked to an establishment licensed to sell alcohol within the Brick Lane CIZ



© Crown copyright and database rights 2020 Ordnance Survey, London Borough of Tower Hamlets 100019288

### Appendix 1: Hotspot Maps B





# **Brick Lane CIZ** Hotspot Map 2018

Between 1 January 2018 and 31 Decemeber 2018 there were 362 incidents of crime or anti-social behaviour which were linked to an establishment licensed to sell alcohol within the Brick Lane CIZ ŝ Matthew's Row Bour Foxs Yard Beingleren Road Old Nichol Street **Incidents per month Redchurch Street** Bacon Street 25 Jan Whitby Street Cheshire Street Feb 27 Sclater Street Mar 24 Street 30 Apr Braithwaite 35 May Code Street 20 Jun Weaver Street Sheba Place Quaker Street 36 Jul Brick Lane Buxton Street Street Aug 33 Blossom Street Calvin Street 35 Sep Elder ' 35 Oct Dray Walk Folgate Street Woodseer Street 32 Nov Daplyn Street Corbet F Yard 30 Dec Hanbury Street Spital Square Spital y Street Lamb Street 0 20 30 40 10 **Crispin Pla** Wilkes Princelet Street Spitalfields Market Links Yard Fournier Street Heneage Street Steward Street **Brushfield Street Gun Street** Casson Street Chicksand Street Fashion Street Artillery Lane whites Row Thrawl Street Frostic Brune Stree Green Flower And Dean Walk Legend Wentworth Stree Street Brick Lane CIZ Resolution Plaza **Borough Boundary** Hotspot Key Low Chill Medium High New Drum Street Chaucer Gar Lemal Braham Street Street Alle

© Crown copyright and database rights 2020 Ordnance Survey, London Borough of Tower Hamlets 100019288

200 Meters

100

0

50

### Appendix 1: Hotspot Maps C





# Brick Lane CIZ Hotspot Map 2019

Between 1 January 2019 and 31 Decemeber 2019 there were 468 incidents of crime or anti-social behaviour which were linked to an establishment licensed to sell alcohol within the Brick Lane CIZ ŝ Matthew's Row Boul Foxs Yard Bennal Green Road ROV ville Street Old Nichol Street Incidents per month Redchurch Street Bacon Street Jan 46 Whitby Street Cheshire Street Feb 43 Sclater Street 57 Street Mar 40 Apr Braithwaite 35 May Code Street 46 Jun Weaver Street Sheba Place Quaker Street 29 Jul Brick Lane Buxton Street Street 39 Aug Stree, Calvin Street 37 Elder 9 Sep Blossom c Oct 50 Dray Walk Folgate Street Woodseer Street Nov 22 Daplyn Street Corbet r Yard Dec 24 Hanbury Street Spital Square Street Spital y Lamb Street 10 20 30 40 50 60 0 Crispin Pla Princelet Street Wilkes Spitalfields Market Links Yard Fournier Street Heneage Street Steward Street **Brushfield Street Gun Street** Casson Street Chicksand Street Fashion Street Artillery Lane whites Row Thrawl Street Frostic Brune Stree Green Dragon Flower And Dean Walk Walk Legend Wentworth Stree Vden Street Brick Lane CIZ Resolution Plaza **Borough Boundary** Hotspot Key Low CUIII Medium High New Drum Street Chaucer Gar Lemai Braham Street Street Alle 100 200 Meters 0 50

© Crown copyright and database rights 2020 Ordnance Survey, London Borough of Tower Hamlets 100019288

#### Appendix 1: Hotspot Maps D



### **Brick Lane CIZ** Hotspot Map 2020

Court

ŝ

Matthew's Row

Street

Bacor

dbury

Stree

Street

Between 1 January 2020 and September 2020 there were 183 incidents of crime or anti-social behaviour which were linked to an establishment licensed to sell alcohol within the Brick Lane CIZ Tomlinson

amlet

Str ree

Redchurch Street

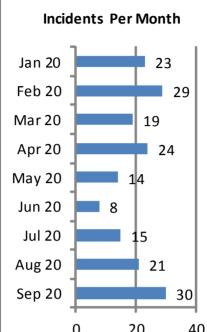
Whitby Stre

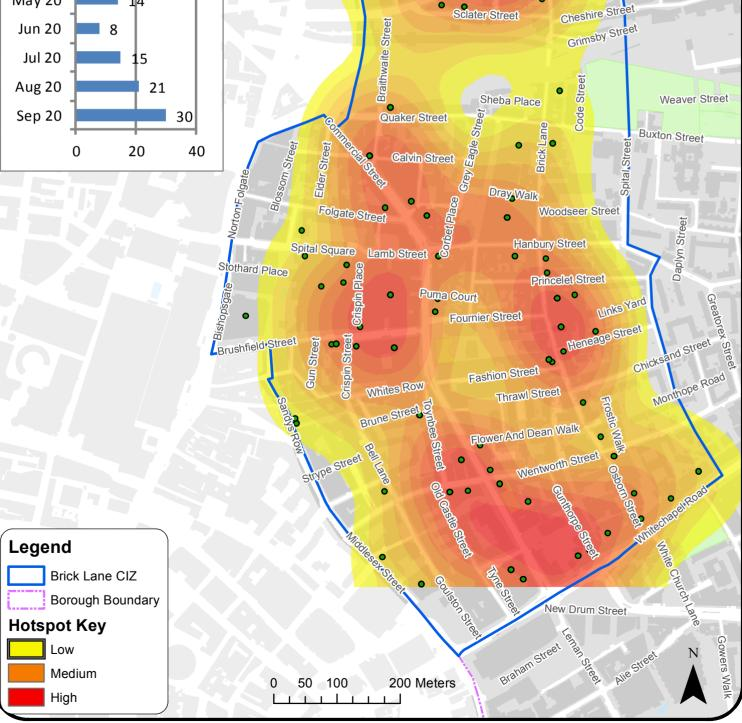
Calvert Avenue

lier

r Street

Boundary St





© Crown copyright and database rights 2020 Ordnance Survey, London Borough of Tower Hamlets 100019288